

Pell Bridge Ramps Phase 2

RIDOT Public Outreach Meeting

March 13, 2023





Pell Bridge Ramps Phase 2 - Tonight's Meeting Agenda





Pell Bridge Ramps Phase 1 & 2 - Partnerships and Support























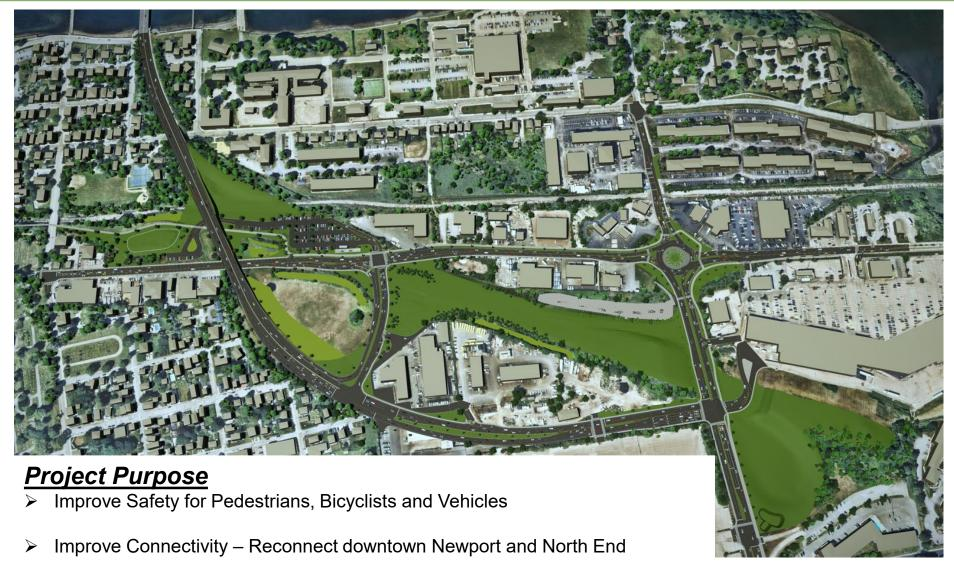








Pell Bridge Ramps Phase 2 – Project Purpose



Free up parcels no longer needed for transportation – (Innovation Hub, Blue Economy, North End Plan, Housing, Open Space, etc.)



Construction Phase began June 2021 and to date we have:

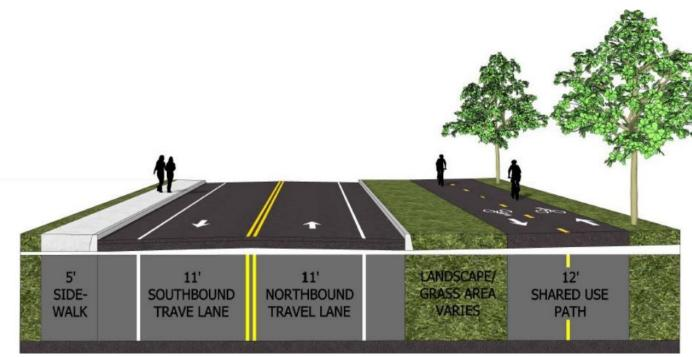
➤ Constructed a new safer modern roundabout and two new roadways (Halsey Boulevard and JT Connell Connector)







- Constructed a new safer modern roundabout and two new roadways (Halsey Boulevard and JT Connell Connector)
- Constructed over 1.5 miles of new sidewalks and shared use paths for pedestrians and bicyclists



- ➤ Constructed a new safer modern roundabout and two new roadways (Halsey Boulevard and JT Connell Connector)
- Constructed over 1.5 miles of new sidewalks and shared use paths for pedestrians and bicyclists
- Installed 71 new catch basins and over 3,000 linear feet of new drainage pipe across the project alignment for improved stormwater drainage





- ➤ Constructed a new safer modern roundabout and two new roadways (Halsey Boulevard and JT Connell Connector)
- Constructed over 1.5 miles of new sidewalks and shared use paths for pedestrians and bicyclists
- Installed 71 new catch basins and over 3,000 linear feet of new drainage pipe across the project alignment for improved stormwater drainage
- ➤ We have provided over 50 project updates to our community stakeholder list describing upcoming work. Including this presentation, we have performed 3 community meetings for construction and a total of 10 meetings since design





Newport City Hall Meeting Photo Credit: Senator Dawn Euer

- ➤ Constructed a new safer modern roundabout and two new roadways (Halsey Boulevard and JT Connell Connector)
- Constructed over 1.5 miles of new sidewalks and shared use paths for pedestrians and bicyclists
- Installed 71 new catch basins and over 3,000 linear feet of new drainage pipe across the project alignment for improved stormwater drainage
- ➤ We have provided over 50 project updates to our community stakeholder list describing upcoming work. Including this presentation, we have performed 3 community meetings for construction and a total of 10 community meetings since design commenced.
- Our Customer Service and Outreach Sections have responded to over 100 constituent questions or comments



Pell Bridge Ramps Phase 2 – Current Temporary Traffic Pattern



Pell Bridge Ramps Phase 2 – Winter/Early Spring Traffic Phase

Four Main Objectives this Winter/Early Spring

- 1.) Connect JT Connell (New Intersection allows straight connection from Van Zandt to Roundabout)
- 2.) Create widened on-ramp for traffic coming from Downtown Newport (slip lane)
- 3.) Demo Admiral Kalbfus Overpass Bridge
- 4.) Re-align Farewell Street/America's Cup Intersection







Pell Bridge Ramps Phase 2 – Objective No. 1 Connect JT Connell



Circa 1967 – JT Connell Highway

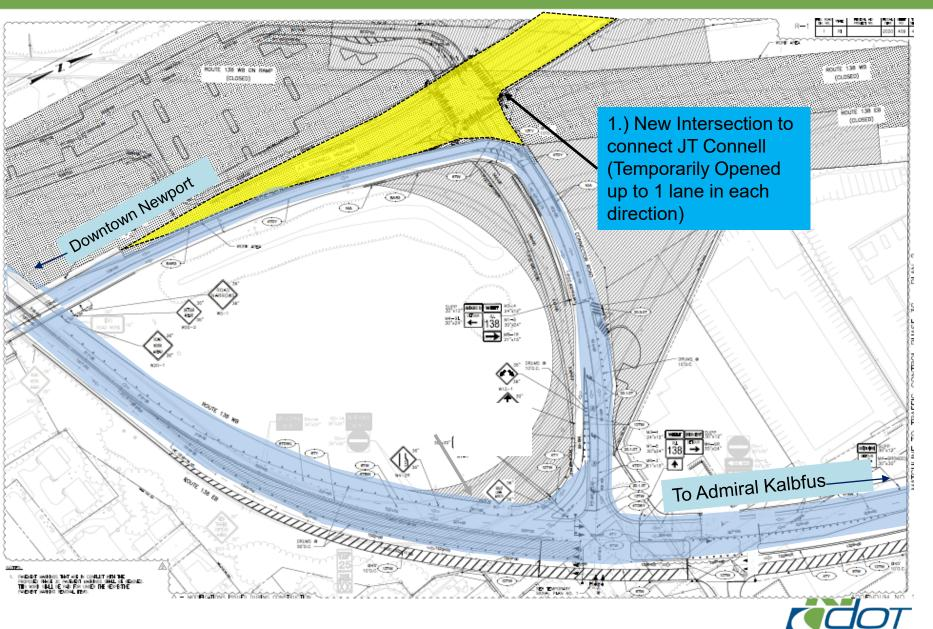


Ref: https://collections.newporthistory.org/Detail/objects/1262

Pell Bridge Ramps Phase 2 – Objective No. 1 Connect JT Connell



Pell Bridge Ramps Phase 2 – Objective No. 1 Connect JT Connell



Pell Bridge Ramps Phase 2 – Objective 1 Connect JT Connell

To Roundabout



To Farewell & Downtown Newport

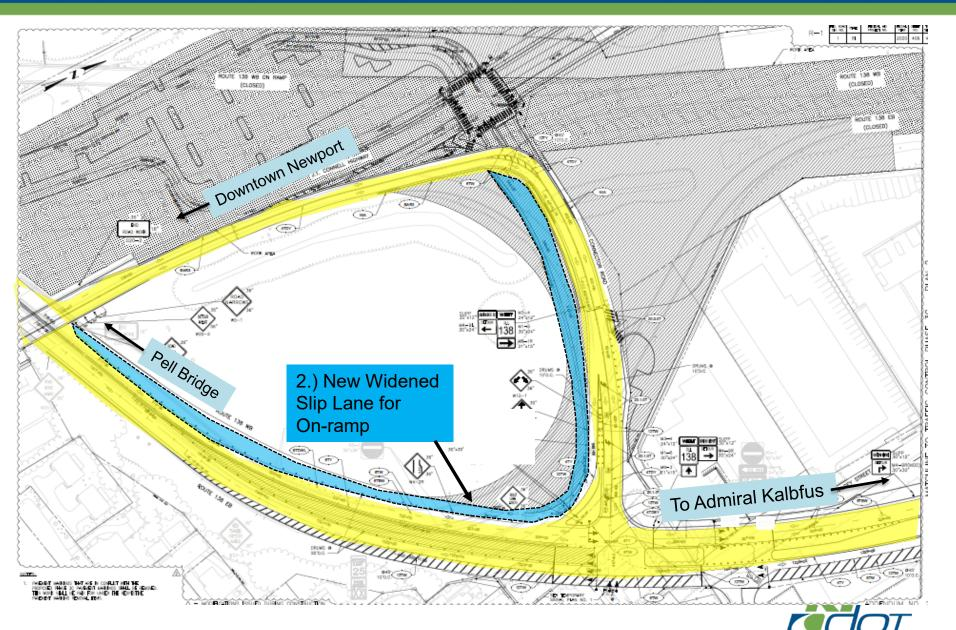


Pell Bridge Ramps Phase 2 – Objective 1 Connect JT Connell





Pell Bridge Ramps Phase 2 – Objective No. 2 New Widened On-Ramp

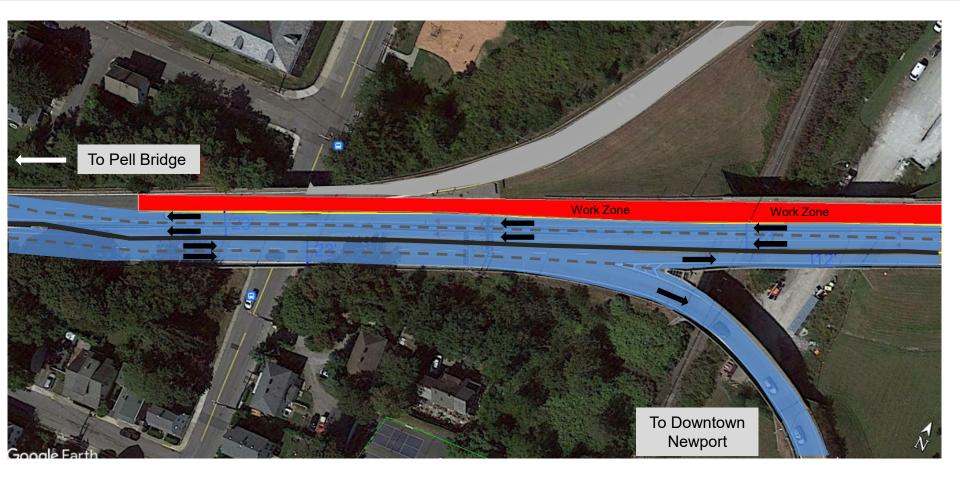


Pell Bridge Ramps Phase 2 - Objective 2 New Widened On-Ramp





Pell Bridge Ramps Phase 2 – Objective No. 2 New Widened On-Ramp



Traffic Pattern at the Overpass Bridges




Pell Bridge Ramps Phase 2 – Objective 3 Demo Road to Nowhere







Pell Bridge Ramps Phase 2 – Objective 3 Demo Road to Nowhere



Pell Bridge Ramps Phase 2 – Objective 4: Realign Farewell Street





Upgrade traffic signal – Improved Circulation and Safety



Pell Bridge Ramps Phase 2 – Look Ahead for Spring/Summer 2023

Spring/Summer 2023 – Anticipated Activities

Admiral Kalbfus Improvements
(Traffic shifts required to construct New Turning
Lane, Median, Drainage, Sidewalks, Shared Use
Path & Plaza Entrance)



Malbone Road and Girard Ave
(New Signal – Provides pedestrian
crossings on all approaches and Up to
75% reduction in broadside and left-turn
crashes)





Pell Bridge Ramps Phase 2 – Look Ahead for Summer 2023

Spring/Summer 2023 – Anticipated Activities

> JT Connell Improvements & Park and Ride

(Installation of Stormwater Improvements, Paving, Sidewalks)





Pell Bridge Ramps Phase 2 – Look Ahead for Spring/Summer 2023

<u>Spring/Summer 2023 – Anticipated</u> <u>Activities</u>

➤ Shared Use Path from America's Cup to Braman Cemetery (Approx. ½ mile)



Site Wide StormwaterImprovements & WetlandRestoration





Pell Bridge Ramps Phase 2 – Look Ahead for Fall 2023

Fall 2023 – Anticipated Activities

> Demolition of Downtown Ramp - Downtown Traffic will utilize Connector Road





Pell Bridge Ramps Phase 2 – Look Ahead for Fall 2023

Fall 2023 – Anticipated Activities

Southern end of Park and Ride & Dog Park

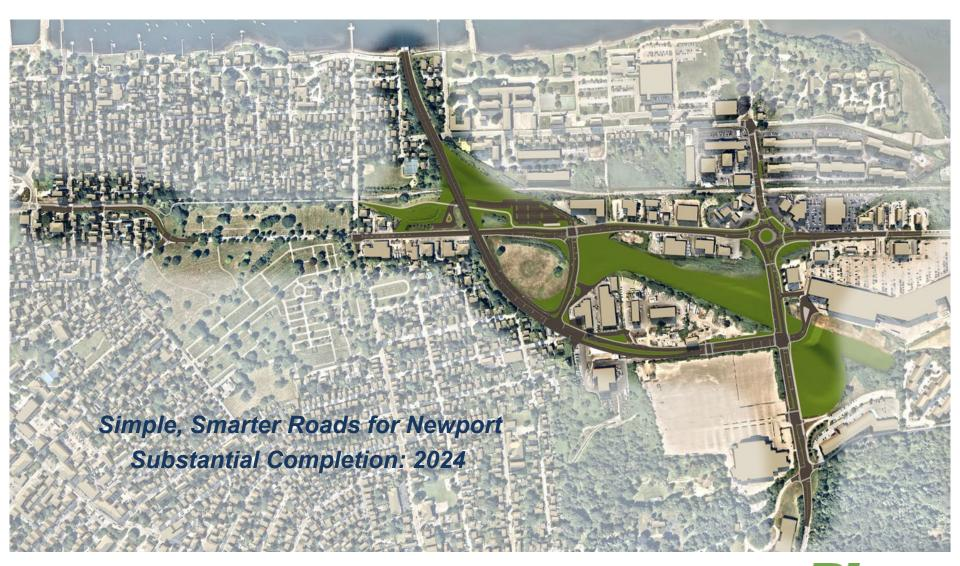
Intersection Work and New Signal at Van Zandt

> Site Wide Landscaping



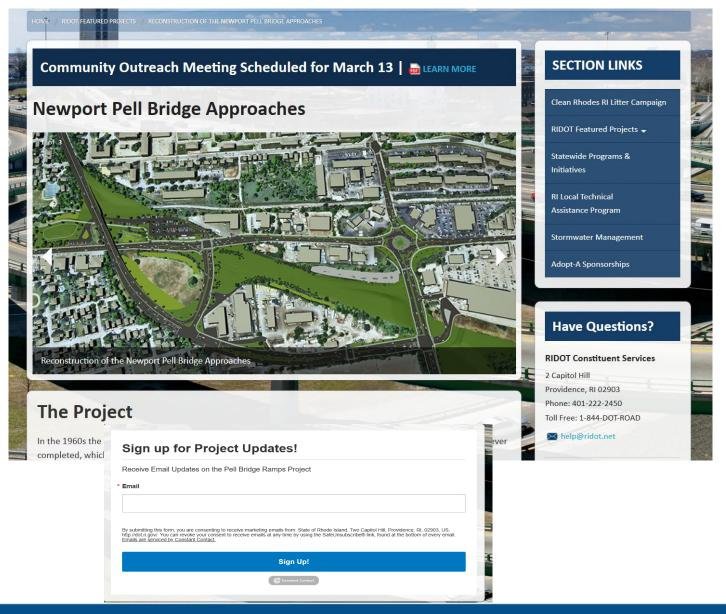


Pell Bridge Ramps Phase 2 – New Alignment





https://www.dot.ri.gov/projects/pellbridgeramps/



- Project Info & Graphics
- Sign up for Project Updates



Pell Bridge Ramps Phase 2



For Additional Questions or Info:

Jody Richards, P.E. RIDOT Project Manager II jody.richards@dot.ri.gov 401-408-3912 Sam Guglielmi RIDOT Community Outreach sam.guglielmi@dot.ri.gov 401-256-1799

